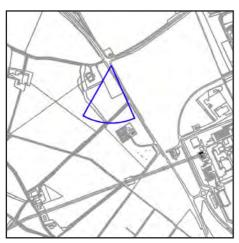
VIEWPOINT SETUP

View 1 Camera location



View 4 Camera location





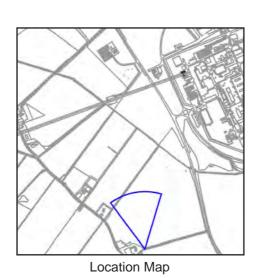
Location Map





Target points used for horizontal alignment: Pylons, wind turbines and fence corner

Target points used for vertical alignment: OS Terrain 5 landscape







Target points used for horizontal alignment: Pylons, flare stacks and processor chimneys

Target points used for vertical alignment: OS Terrain 5 landscape

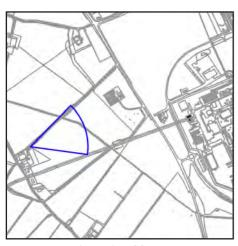


Project: Client: St Fergus Gas 132/11kV Substation Scottish & Southern Electricity Networks-Viewpoint Setup

Title: Figure: Revision:

View 5 Camera location







Location Map



Target points used for horizontal alignment: Pylons, flare stacks and processor chimneys

Target points used for vertical alignment: OS Terrain 5 landscape Project: Client:

Title: Figure: Revision: St Fergus Gas 132/11kV Substation Scottish & Southern Electricity Networks-Viewpoint Setup