

## **Annex E (Part 2) - Photo Montages**

## **November 2022**





**Crarae Substation** 

Figure: E.5a
Viewpoint 1: Unclassified road, north of development

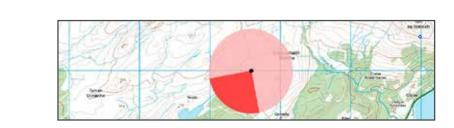
**ERM** 




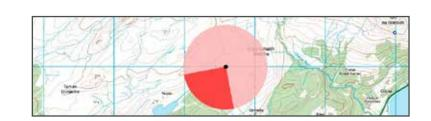
OS reference: 196564 E 697973 N
AOD: 163 m
Direction of view: 200°
Distance to development: 0.325 km

Horizontal field of view: 90° (cylindrical projection)
Principal distance: 812.5 mm
Paper size: 841 x 297 mm (half A1)
Correct printed image size: 820 x 201 mm

Camera: Canon 5DS
Lens: 50mm
Camera height: 1.5 m AGL
Date and time: 02-12-2021 14:20







OS reference: 196564 E 697973 N
AOD: 163 m
Direction of view: 200°
Distance to development: 0.325 km

Horizontal field of view: 90° (cylindrical projection)
Principal distance: 812.5 mm
Paper size: 841 x 297 mm (half A1)
Correct printed image size: 820 x 201 mm

Camera height: 1.5 m AGL
Date and time: 02-12-2021 14:20





Figure: E.5b
Viewpoint 1: Unclassified road, north of development



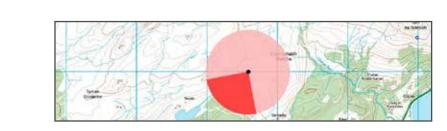
Figure: E.5c
Viewpoint 1: Unclassified road, north of development



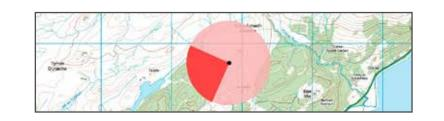


OS reference: AOD: Direction of view: 200°
Distance to development: 0.325 km Horizontal field of view: 90° (cylindrical projection)
Principal distance: 812.5 mm
Paper size: 841 x 297 mm (half A1)
Correct printed image size: 820 x 201 mm

Camera height: 1.5 m AGL
Date and time: 02-12-2021 14:20







OS reference: 196769 E 697671 N
AOD: 177 m
Direction of view: 265°
Distance to development: 0.385 km

Horizontal field of view:
Principal distance:
Paper size:
Correct printed image size:

90° (cylindrical projection)
812.5 mm
841 x 297 mm (half A1)
820 x 201

Camera: Canon 5DS Lens: 50mm Camera height: 1.5 m AGL Date and time: 02-12-2021 14:01








Figure: E.6b
Viewpoint 2: Unclassified road, east of development

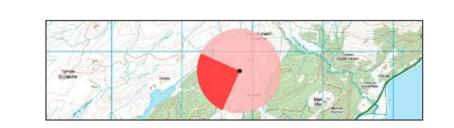





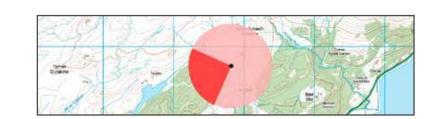
OS reference: 196769 E 69
AOD: 177 m
Direction of view: 265°
Distance to development: 0.385 km

Horizontal field of view: 90° (cylindrical projection)
Principal distance: 812.5 mm
Paper size: 841 x 297 mm (half A1)
Correct printed image size: 820 x 201

Camera: Canon 5DS Lens: 50mm Camera height: 1.5 m AGL Date and time: 02-12-2021 14:01







OS reference: 196769 E 697671 N
AOD: 177 m
Direction of view: 265°
Distance to development: 0.385 km

Horizontal field of view:
Principal distance:
Paper size:
Correct printed image size:

90° (cylindrical projection)
812.5 mm
841 x 297 mm (half A1)
820 x 201

Camera: Canon 5DS Lens: 50mm Camera height: 1.5 m AGL Date and time: 02-12-2021 14:01





Figure: E.6c
Viewpoint 2: Unclassified road, south west of development



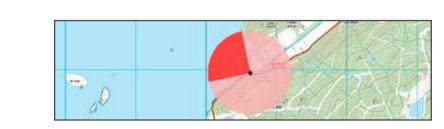
Figure: E.7a
Viewpoint 3: Inver restaurant car park, off B8000



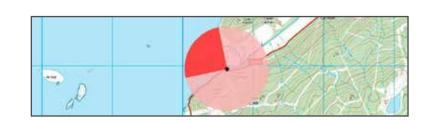


OS reference: AOD: Direction of view: 300°
Distance to development: 5km Horizontal field of view: 90° (cylindrical projection)
Principal distance: 812.5 mm
Paper size: 841 x 297 mm (half A1)
Correct printed image size: 820 x 201

Camera height: 1.5 m AGL
Date and time: 01-12-2021 14:49







OS reference: AOD: AOD: 19 m
Direction of view: 300°
Distance to development: 5km

Horizontal field of view: 90° (cylindrical projection)
Principal distance: 812.5 mm
Paper size: 841 x 297 mm (half A1)
Correct printed image size: 820 x 201

Camera height: 1.5 m AGL
Date and time: 01-12-2021 14:49







Figure: E.7c
Viewpoint 3: Inver restaurant car park, off B8000





OS reference: AOD: Direction of view: 300°
Distance to development: 5km Horizontal field of view: 90° (cylindrical projection)
Principal distance: 812.5 mm
Paper size: 841 x 297 mm (half A1)
Correct printed image size: 820 x 201

Camera height: 1.5 m AGL
Date and time: 01-12-2021 14:49

