

Annex R - Cultural Heritage Appraisal and Site Gazetter

August 2022





New Gaz ID	Asset Name	Description	Designation	ID
CE_001	Crarae	A spectacular Himalayan-style woodland garden containing many rare and unusual plants, Crarae is also notable for its forestry planting, displaying the shape and growth habits of many interesting trees. Crarae Gardens were laid out in the 20th century within a late 19th century designed landscape. The site has outstanding horticultural interest, some historical interest, and some interest in nature conservation.	Garden and Designed Landscape	GDL00118
CE_002	Brainport Bay, stone alignments and quern quarries	The monument is a site believed to have been used for astronomical observations, associated with a number of artefact quarrying sites, and comprises several elements: 1. The main alignment is a terraced platform, c. 30 m by 12 m. Two small standing stones within the platform have been erected in modern times. Excavation has recovered prehistoric flints and an ironworking hearth, radiocarbon dated to the period AD 135 - AD 976. Some 50 m northeast of the platform a rock outcrop bears cupmarks at its east end and a quern quarry displaying rough-outs on its west end. To the southwest of the platform there is a revetted outcrop with a bank behind. This outcrop may be related to the main platform, as may a boulder setting between the two features. 2. The Oak Bank alignment: 240 m northwest of the main alignment lie two cup and groove marked boulders, a recumbent stone and a quern quarry, spread over an area c. 60 m by 40 m. 3. A further alignment: 200 m west-southwest of the main alignment an arrangement of standing stones and recumbent stones covers an area c. 40 m by 30 m. 4. A carved stone: 300 m north of the main alignment a rock outcrop bears patterns of incised lines on its top, south and west faces. It may have been related to a vanished stone cairn. The monument is of national importance because the	Scheduled Monument	SM5283



New Gaz ID	Asset Name	Description	Designation	ID
		physical remains have been cited in relation to consideration of the astronomical significance of prehistoric monuments.		
CE_003	Crarae Lodge, long cairn	This site is a prehistoric ritual and funerary long cairn added the HES 19/08/1963. No additional information has been provided by HES.	Scheduled Monument	SM2310
CE_004	Minard Cross, Free Church Manse	This site consists of a carved stone cross that is free-standing. It was added to the HES in 09/01/1979, no additional information has been provided.	Scheduled Monument	SM4071
CE_005	Feorlin: Shieling	Sheiling site identified by staff from West Argyll Forest District during operations in the Kilmichael forest area: WAFD Site ID 1282: a square building shape about six metres in length. Information from West Argyll Forest District (Source: David McPhie).	Non-Designated	WOSAS 59439
CE_006	Feorlin: Shieling huts	Sheiling located near the summit of a low ridge, c.250 m southwest of Feorlin farm, settings of stones probably include the ruins of a summer shieling.	Non-Designated	WOSAS 4598
CE_007	A'Churach: Bank (Earthwork)	Possible turf bank	Non-Designated	WOSAS 67205
CE_008	A'Churach: Dyke (WOSAS 67219)	Stone and turf dyke, approximately 7 m	Non-Designated	WOSAS 67219



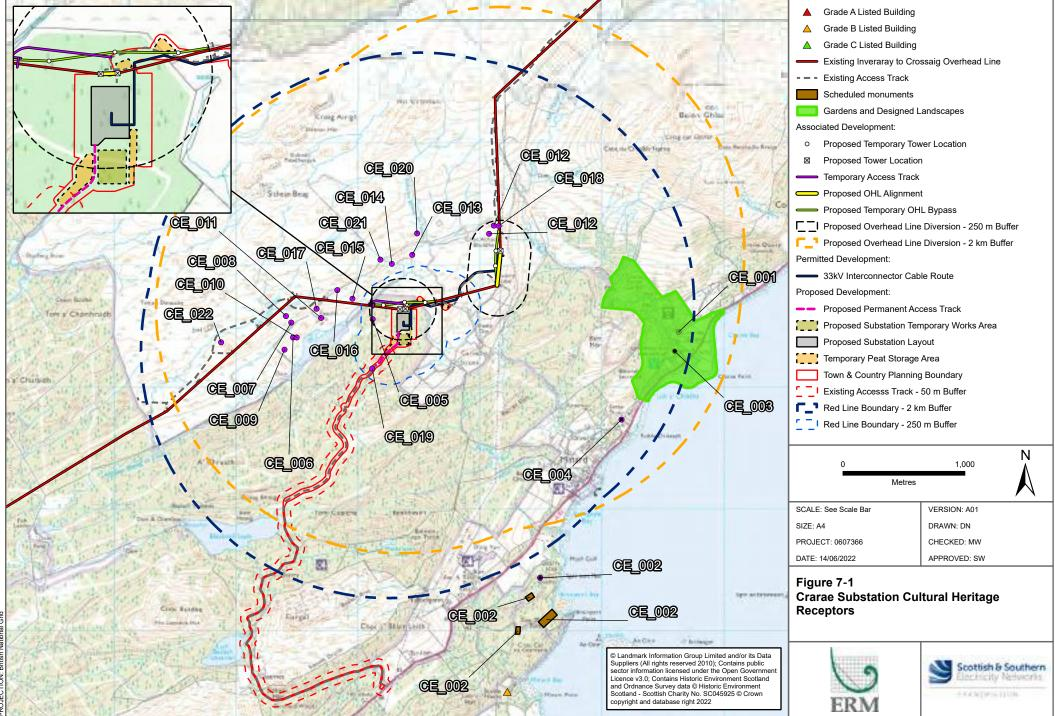
New Gaz ID	Asset Name	Description	Designation	ID
CE_009	Feorlin: Cup Marked Rock (Prehistoric) (CanID 40012)	On the summit of a low ridge, c. 340 m southwest of Feorlin farm, is a pointed boulder with 4 cupmarks on its SW face, surrounded by a possible setting of boulders.	Non-Designated	CanID 40012
CE_010	Feorlin: Standing Stone (Prehistoric)(Possibl e), Stone Setting (Neolithic)-(Bronze Age)	On the summit of a low ridge, c. 140 m southwest of Feorlin farm, is a setting of boulders and nearby a horizontal stone with a perfectly circular cavity about 175 mm diameter and 150 mm deep, and a possible prone megalithic stone.	Non-Designated	CanID 40014
CE_011	Feorlin: Farmstead	A farmstead comprising one unroofed building, four roofed buildings, one of which is a long building, and one enclosure is depicted on the 1st edition of the OS 6-inch map (Argyllshire 1875, sheet cl). Three unroofed buildings, one partially roofed long building and one enclosure are shown on the current edition of the OS 1:10000 map (1975).	Non-Designated	WOSAS 44850
CE_012	Cnoc Achaidh Bhuide / Garvachy: Farmstead (poss), enclosure, cultivation remains, quarries	Pre-improvement farmstead, enclosure, cultivation remains, it is a large enclosure measuring c.300 m northeast-southwest by c. 20 northwest-southeast containing rig and furrow in reverse southern form.	Non-Designated	WOSAS 66685
CE_013	A'Churach: Dyke	The site is a length of stone dyke eroded by stream.	Non-Designated	WOSAS 67199



New Gaz ID	Asset Name	Description	Designation	ID
CE_014	A'Churach: Dyke	The site is a length of dry stone dyke, measuring approximately 50 m, orientated northwest-southeast, possible turf bank perpendicular to southeast end of dyke.	Non-Designated	WOSAS 67200
CE_015	A'Churach: Dyke	The site is a Length of dry stone and stone/turf dyke, measuring approximately 30 m.	Non-Designated	WOSAS 67202
CE_016	A'Churach: Dyke	The site is the tumbled remains of dry stone dyke.	Non-Designated	WOSAS 67203
CE_017	A'Churach: Dyke	The site is a dry stone bank/revetment	Non-Designated	WOSAS 67204
CE_018	A'cruach: Enclosure (Post Medieval) (Possible)	Enclosure, defined by a fragmentary stone and turf bank, 0.8 m wide and up to 0.6 m high and measured perhaps 20 m.	Non-Designated	CanID 320548
CE_019	Standing Stone	A standing stone of unknown date stood on the northwest side of a forestry track. The stone was c.1.6 m high and 1.2 m wide and had some moss coverage. Originally numbered (CE_032) but changed due to design alterations.	Archaeological Walkover	CR10
CE_020	A'Chruach possible cairn	Possible cairn, approx. 1 m across Lancaster, S., 'A'Chruach, Kilmichael Forest, Argyll: Archaeological Walkover Survey', WA Heritage (2012)	Non-Designated	WOSA67213
CE_021	A'Chruach dyke	Length of dry stone dyke, approximately respecting current line of track. Lancaster, S., 'ALChruach, Kilmichael Forest, Argyll: Archaeological Walkover Survey', WA Heritage (2012)	Non-Designated	WOSA67201



New Gaz ID	Asset Name	Description	Designation	ID
CE_022	Allt an Dubhair 'Settlement'; Indeterminate Remains	Inventorised as hut. No discernible traces at given point, but in relatively proximity to other cairn/hut/shieling sites recorded during walkover (WA 2023). Lancaster, S., 'A'Chruach, Kilmichael Forest, Argyll: Archaeological Walkover Survey', WA Heritage (2012)	Non-Designated	WOSA 4617



An Suidhe, Craig Murrail, Crarae, and Crossaig North proposed 275kV Substations, Argyll Archaeological Walkover Survey Report

AOC Project No: 26020 October 2021





An Suidhe, Craig Murrail, Crarae, and Crossaig North proposed 275kV Substations, Argyll

Archaeological Walkover Survey Report

On Behalf of: ERM

6th Floor 102 West Port Edinburgh EH3 9DN

National Grid Reference (NGR): An Suidhe – NN 04900 05670

Crarae - NR 96270 97360 Craig Murrail - NR 87360 90960 Crossaig - NR 82590 50310

AOC Project No: 26020

Prepared by: Lindsey Stirling

Illustration by: Lindsey Stirling

Date of Report: 22nd October 2021

This document has been prepared in accordance with AOC standard operating procedures.

Author: Lindsey Stirling Date: 22/10/2021

Approved by: Vicky Oleksy Date: 28/10/2021

Draft/Final Report Stage: Final Date: 28/10/2021

Enquiries to: AOC Archaeology Group

The Old Estate Office Rosehaugh Estate

Avoch IV9 8RF

Tel. 01463 819841 Mob. 07972 259255

E-mail inverness@aocarchaeology.com

Contents

		Page
List	t of Figures	iv
	t of Plates	
List	t of appendices	
1	NON-TECHNICAL SUMMARY	1
2	INTRODUCTION	
	2.1 Proposed Development	2
	2.2 Topographical & Geological Conditions	2
3	OBJECTIVES	2
4	METHODOLOGY	3
5	WALKOVER AND WINDSCREEN SURVEY RESULTS	3
6	SETTING ASSESSMENTS	5
7	CONCLUSION AND RECOMMENDATIONS	
	7.1 Direct impacts	9
	7.2 Indirect impacts	10
8	REFERENCES	

List of Figures

Figure 1: An Suidhe location

Figure 2: Craig Murrail location

Figure 3: Crarae location

Figure 4: Crossaig North location

Figure 5: An Suidhe survey results

Figure 6: Craig Murrail survey results

Figure 7: Crarae survey results

Figure 8: Crarae substation showing archaeological assets

Figure 9: Crarae access track showing archaeological assets

Figure 10: Crossaig North survey results

List of Plates

Plate 1: Landscape view of An Suidhe study area, facing northwest

Plate 2: Landscape view of An Suidhe study area, facing northwest

Plate 3: Overgrown drystone dyke ASO1, facing northwest

Plate 4: Landscape view of An Suidhe OHL tie-in, facing northeast

Plate 5: Overgrown drystone dyke ASO3, facing southwest

Plate 6: Landscape view of Craig Murrail, facing southwest

Plate 7: Landscape view of Craig Murrail, facing northwest

Plate 8: Location shot of Auchoish cairn (CM02) and shieling (CM03), showing dense forestry, facing southwest

Plate 9: Location shot of cup-marked stone CM01, facing east

Plate 10: Landscape view of Crarae and location of shieling CR06 in forestry, facing southwest

Plate 11: Location of standing stone CR10, facing northeast

Plate 12: Location of possible settlement asset CR01, facing east

Plate 13: Location of possible settlement asset CR02, facing north

Plate 14: Location of settlement asset CR04, facing southwest

Plate 15: Location of bridge CR03, facing southwest

Plate 16: Location of bridge CR05, facing northwest

Plate 17: Landscape view of Crossaig North, facing northwest

Plate 18: Landscape view of Crossaig North OHL tie-in, facing northwest

Plate 19: Location of possible settlement CN01, facing southwest

Plate 20: Location of settlement asset CN02 under turning circle, facing northeast

Plate 21: Landscape view of Braids settlement CN04, facing southwest

Plate 22: Record shot of Old Bridge of Douglas ASO5, facing southeast

Plate 23: Approximate view from Auchoish cairn CM02 towards substation, facing northeast

Plate 24: Location shot of Achnabreck rock carvings CM05, facing southeast

Plate 25: Record shot of cup-and-ring marked rock CM05, facing northeast

Plate 26: Landscape condition around Achnabreck rock carvings CM05-06, facing north

Plate 27: Location shot of Stane Alane standing stone CM04, facing southeast

Plate 28: Landscape view of Brainport Bay asset CR07 looking towards the substation, facing northwest

Plate 29: Record shot of Crarae Lodge long cairn CR08, facing southwest

Plate 30: Record shot of Crarae Garden CR09, facing northwest

List of appendices

Appendix 1: Asset Gazetteer

Appendix 2: List of Survey Photographs

1 NON-TECHNICAL SUMMARY

- AOC Archaeology Group (AOC) was commissioned by Environmental Resources Management (ERM) on behalf of Scottish Hydro Electric Transmission (SHE Transmission) to undertake an archaeological walkover survey with regard to four proposed new 275kV Substations at An Suidhe, Craig Murrail, Crarae, and Crossaig North in Argyll. The walkover survey results will be used to support applications for planning permission for the four substations. The walkover survey was conducted over accessible land at the proposed substation sites and overhead line (OHL) tie-ins, alongside a windscreen survey of the potential access roads, and setting assessments of several designated assets within 2km as specified in the Written Scheme of Investigation (WSI) (ERM 2021).
- 1.2 At An Suidhe, walkover survey identified one asset within the study area, the remains of a post-medieval drystone wall. Three other similar walls were identified along the access route. There is potential for these assets to be impacted by construction works and access track improvements, and mitigation measures to allow recording of the structures before removal have been recommended. A setting assessment was carried out for the nearby Old Bridge of Douglas at Claonairigh, and it was determined that the development would pose only low to negligible impact to the monument.
- 1.3 At Craig Murrial, two assets were identified within the study area: the scheduled Auchoish long cairn and a nearby shieling. There is potential for these assets to be impacted by construction works and access track improvements, particularly in the form of impacts to the setting of the cairn. Mitigation measures in the form of protective buffer zones have been recommended. A cup-marked stone is also located near the access track, and although unlikely to be directly impacted by access track improvements, demarcation may be necessary. Setting assessments were carried out for Achnabreck prehistoric rock carvings and Stane Alane standing stone, and it was determined that the development would pose only low to negligible impacts to the monuments.
- 1.4 At Crarae, walkover survey identified two assets within the study area, a shieling and a standing stone. There is high potential for these assets to be impacted by construction works and access track improvements, and mitigation measures of protective buffer zones and archaeological excavation have been recommended. Several other assets, comprising mainly post-medieval settlement remains, were identified along the access track routes. These are unlikely to be directly impacted but protective buffer zones may be necessary. Setting assessments were carried out for the nearby Brainport Bay stone alignments and quern quarries, Crarae long cairn, and Crarae Garden, and it was determined that the development would pose only low to negligible impact to the monuments.
- 1.5 At Crossaig North, walkover survey did not identify any heritage assets within the study area. Several assets, comprising post-medieval settlement, were identified along the access track routes. While the majority of these are unlikely to be impacted, protective buffer zones have been recommended. For one settlement site, recorded as being buried underneath the track, archaeological watching brief is recommended during groundbreaking in this area. There were no designated assets requiring setting assessment in the vicinity of Crossaig.

2 INTRODUCTION

2.1 Proposed Development

- 2.1.1 AOC was commissioned by ERM on behalf of SHE Transmission to undertake an archaeological walkover survey with regard to four proposed new 275kV Substations in Argyll. The walkover survey results will be used to support applications for planning permission for the four substations. The walkover survey was conducted over accessible land at the proposed substation Sites and overhead line (OHL) tie-ins, alongside a windscreen survey of the potential access roads, and setting assessments of several designated assets within 2km as specified in the Written Scheme of Investigation (WSI) (ERM 2021).
- 2.1.2 The Sites lie within the administrative area of Argyll and Bute Council which is advised on archaeological matters by West of Scotland Archaeology Service (WoSAS). The works were carried out in accordance with current standards and guidance for archaeology, cultural heritage, planning and policy as listed in the WSI (ERM 2021).

2.2 Topographical & Geological Conditions

2.2.1 An Suidhe, Craig Murrail and Crarae substation Sites are located on high ground on the northwest side of Loch Fyne, Argyll, with Crossaig North substation located on the east side of the Kintyre peninsula (Figures 1-4). All of the Sites comprised predominantly mature forestry plantation or recently felled open ground. According to the British Geological Survey Geoindex (BGS 2021), An Suidhe stands on metamorphic bedrock of Ardrishaig Phyllite Formation that formed approximately 541 to 1000 million years ago in shallow carbonate seas which were later altered by low-grade metamorphism. The superficial deposits are Till formed under ice age conditions. Crarae stands on metamorphic bedrock of Dalradian Supergroup that formed from igneous rocks approximately 541 to 1000 million years ago. No superficial deposits are recorded, but the surrounding landscape has deposits of Till and Peat. Craig Murrail stands on metamorphic bedrock of Crinan Grit Formation originally formed in deep seas approximately 541 to 1000 million years ago, with superficial deposits of Till. Crossaig North stands on metamorphic bedrock of Beinn Bheula Schist Formation formed from sedimentary rocks in deep seas approximately 541 to 1000 million years ago.

3 OBJECTIVES

- 3.1 The Chartered Institute for Archaeologists (CIfA 2020) defines an archaeological field evaluation as 'a limited programme of non-intrusive and/or intrusive fieldwork which determines the presence or absence of archaeological features, structures, deposits, artefacts or ecofacts within a specified area or site on land...field evaluation defines their character, extent, quality and preservation, and enables an assessment of their worth in a local, regional, national or international context as appropriate.'
- 3.2 The objectives of the work were to:
 - Establish the presence or absence of known archaeological remains within the Proposed
 Development and Associated Development area and record their condition and extent, input
 into project baseline;
 - Establish the presence or absence of previously unknown archaeological remains within the Proposed Development and Associated Development area and to develop a baseline of heritage constraints and input into project design;
 - Assist in the formulation of recommendations for further measures necessary to mitigate the impact of the development on the archaeological resource; and
 - Aid the development of a proposal for further archaeological investigation within a programme of research.

4 METHODOLOGY

- 4.1 Archaeological walkover survey was conducted across the option footprints for the four substation Sites and the surrounding areas to allow for changes to the proposed footprint. The study areas were walked systematically by two archaeologists, with focus on areas of archaeological potential, such as along watercourses and areas of known assets or improved ground. Areas of dense forestry were not surveyed due to their inaccessibility, and areas of recently felled trees were generally viewed from a vantage point but not walked in their entirety due to hazardous ground conditions.
- 4.2 Heritage assets were recorded using written descriptions and high resolution digital photography, as well as their locations being recorded using ArcGIS Collector app on a mobile device. Each asset was given a unique identifying number preceded by a two-letter code referring to the nearest substation (An Suidhe = AS; Craig Murrail = CM; Crarae = CR; Crossaig North = CN). The heritage assets referred to in the text are listed in the Gazetteer in Appendix 1. A full list of all heritage assets identified in proximity to the substations is included in the WSI (ERM 2021). A list of all photographs taken during the survey is provided in Appendix 2.
- 4.3 Windscreen survey of the proposed access tracks for each Site was also carried out by driving along the routes to allow for visual inspection of the tracks and verges. In particular, the locations of known heritage assets were checked to assess any potential impacts from road improvement works.
- 4.4 Setting assessments were carried out for eight designated assets within 2km of the Sites, as specified in the WSI (ERM 2021). Where accessible, the assets were visited and notes made on their nature, setting, and condition. A photographic record was taken to support the setting assessments.

5 WALKOVER AND WINDSCREEN SURVEY RESULTS

5.1 An Suidhe

- 5.1.1 The proposed An Suidhe substation lies on a steep east-facing slope within forested and recently felled ground on the west side of Douglas Water, north of Killean (Figure 5; Plates 1-2). It lies approximately 6km southwest of Inveraray and is accessed via a track from the A83 near Killean, Inveraray. The existing substation lies c.500m to the south. Due to the presence of dense forestry, it was not possible to access all parts of the study area.
- 5.1.2 One previously unrecorded asset was noted within the study area, located near the southeast corner of the substation footprint. The asset (ASO1) comprised the remains of a drystone wall, heavily overgrown with moss and bracken, measuring c.1.2m high and 0.6m wide (Plate 3). It appears to have been previously truncated by the installation of existing access tracks, though it is possible further remains survive under thick vegetation within the wider area.
- 5.2.3 No other assets were visible within the study area. The ground conditions, which consisted of large areas of clear fell and mature forestry suggest poor potential for archaeological remains to survive. The most likely locations for archaeological remains to survive would be along the stream courses, which are both more favourable positions for human activity and less likely to have been disturbed by forestry activities. A slightly flat platform was noted at the lower/northeast end of the Tom a' Challtuinne ridge, which may also have potential for archaeological assets, however, it has recently been subject to clear fell.
- 5.1.4 The OHL tie-in lay on the southwest side of the proposed substation Site, along Tom nam Buachaillean. The route runs through mature conifer plantation, alongside an existing forestry track (**Plate 4**). Due to the dense forestry there is low potential for buried archaeological remains to survive.
- 5.1.5 The access to the Site runs on an existing gravel track predominantly bordered by forestry, with some improved fields near the entrance from the A83. Three previously recorded archaeological assets (AS02-04) were present along the route, comprising drystone walls of similar construction to AS01 (Plate 5). These walls form large,

interconnected enclosures visible on both modern and historic mapping and are likely part of a field system associated with the post-medieval settlement at Killean. Walls ASO2-03 both end alongside the existing track and have possibly been previously truncated by the track.

5.2 Craig Murrail

- 5.2.1 The proposed Craig Murrail substation lies on the southeast side of a small knoll within forested and recently felled ground between Auchoish and Craigmurrail (**Figure 6**; **Plates 6-7**). It lies approximately 3.5km east of Cairnbaan and is accessed via a track off the A816 near Achnabreck. Due to the presence of dense forestry, it was not possible to access all parts of the study area.
- 5.2.2 No previously unrecorded assets were identified within the study area and the presence of large areas of clear fell and dense forestry suggest the potential for archaeological remains to survive is poor. Two previously known assets (CM02-03) are located on the west side of the study area, however, they could not be accessed during the survey due to their location within dense forestry (**Plate 8**). The assets comprise Auchoish long cairn (SM173), a scheduled chambered cairn, and a shieling located nearby. Based on aerial imagery, both assets survive within a small woodland clearing.
- 5.2.3 The access track to the Site runs along an existing forestry track, bordered predominantly by mature conifer plantation on both sides. A cup-marked stone CM01 is recorded near the south side of the track at Achnabreck. The cup-marked stone was not visible from the track during the windscreen survey and appears to lie within rough ground, with a stand of trees shielding it from the track (**Plate 9**).

5.3 Crarae

- 5.3.1 The proposed Crarae substation lies on a north-facing slope within forested and recently felled ground between Garvachy and Feorlin, on the east side of Feorlin reservoir (Figures 7-9; Plate 10). It lies approximately 2km northwest of Minard and is accessed via a track off the A83 near Birdfield, with a second access track leading to Crarae from Craig Murrail substation. It should be noted that due to landowner permissions, survey was not carried out on the northeast part of the study area (outside the forestry plantation) nor on the access track leading from Garvachy around the north side of the substation to Feorlin and then west to Tom a' Churaidh. The OHL tie-in locations were also not accessible due to landowner permissions.
- 5.3.2 One previously unrecorded asset (CR10) was identified within the study area, comprising a standing stone of unknown date next to an overgrown forestry track. The stone stood to c.1.6m high and 1.2m wide and was partly moss-covered (**Plate 11**). The stone lies within an heavily wooded area over 200m from the proposed substation footprint.
- 5.3.3 One previously known asset (CR06) lies within the proposed substation footprint. CR06 comprises a shieling structure situated on top of a small knoll, however, it could not be accessed during survey due to dense tree coverage (**Plate 10**). Aerial imagery suggests the asset survives in a small woodland clearing.
- 5.3.4 The access track between Craig Murrail and Crarae consists of a gravel forestry track, bordered almost entirely by mature plantations on either side. The access from the substation to the Birdfield entrance is similarly forested. Five previously known assets lie in close proximity to this track. The assets comprise three instances of post-medieval settlement/buildings (CR01-02, CR04) and two bridges (CR03, CR05). At Dippin Burn (CR01) and Craigans (CR02) no remains of the assets were visible from the track and it is likely the structures only survive as low footings which are obscured by vegetation (Plates 12-13).
- 5.3.5 At Tunns (CR04), the remains of an upstanding, ruinous barn or steading structure were present on the west side of the access track (**Plate 14**). The main structure survives to roof height, although the roof is no longer present, and there are smaller structures attached.

- 5.3.6 The two previously recorded bridges (CR03, CR05) were situated on the main access track and are currently used for all traffic (**Plates 15-16**). Both were constructed with concrete abutments supporting a flat metal frame over which the track was built. They appear to be relatively modern in origin.
- 5.3.7 The northern section of the track between Garvachy, Feorlin, and Tom a' Churaidh, lies in open ground but was not surveyed due to landowner permissions. Several previously known assets are recorded along the route, most notably around the abandoned settlement of Feorlin. Both OHL tie-ins also lie close to known post-medieval settlement remains.

5.4 Crossaig North

- 5.4.1 The proposed Crossaig North substation lies on a gentle east-facing slope within forested ground adjacent to the existing substation located on the B842 south of Crossaig (Figure 10; Plate 17). Access to the Site is also gained via the Kintyre haul road, which starts at the A83 near Killean, Tayinloan and crosses east across the peninsula, past Braids, Deucheran Hill, and Auchenbreck before turning north at Dearg Allt to run approximately parallel to the B842. It should be noted that due to landowner permissions, the section of access track between Dearg Allt and Allt a' Bhealaich could not be surveyed.
- 5.4.2 No archaeological assets were identified or previously known within the substation study area, however, it should be noted that mature forestry cover made much of the area inaccessible. Due to the presence of forestry plantation, the potential for archaeological remains to survive in the area is relatively low. The WoSAS's Historic Environment Record notes one asset, a milestone, near the entrance to the existing substation.
- 5.4.3 The route of the OHL tie-ins also lay within mature forestry, and they could only be partly surveyed due to fallen trees blocking the area (**Plate 18**). Aerial imagery indicates both OHL tie-ins are within forestry and as such there is low potential for archaeological remains to survive.
- 5.4.4 The access track to the Site runs across the Kintyre peninsula through a mixture of mature forestry, open moorland, and improved agricultural land. Four previously known assets (CN01-04) were identified within close proximity to the track, all comprising the remains of post-medieval settlement, with the locations of several quarries also recorded in the Historic Environment Record.
- 5.4.5 Two post-medieval settlements (CN01-02) were located near the access track on the southeast side of Deucheran and Farachen Hills. No remains of the assets were visible during the windscreen survey. Deucheran Beag (CN01) may have been obscured by thick vegetation along the edge of the track (Plate 19). Deucheran Mor (CN02) was recorded as having been buried below the turning circle on the existing forestry track and although no sign of the asset was visible, sub-surface remains have the potential to survive (Plate 20). Two possible shielings (CN03) are also recorded on the west side of the track near Allt Deucharan. No remains of these assets were visible from the track and it is possible they are located on the opposite side of the stream.
- 5.4.6 The remains of a stone dyke (CN04) were visible from the track at the north side of Braids settlement (**Plate 21**). The dyke ended at the bank and ditch running along the edge of the track and it is possible it was truncated by previous track creation. Other dykes associated with the post-medieval settlement at Braids are present alongside the track in this area. Several cup-marked rocks are also known in the Braids area, but none are located within close proximity to the track.

6 SETTING ASSESSMENTS

- 6.1 Eight designated assets within 2km of the Sites were identified within the WSI (ERM 2021) as having potential for impact to their settings. These assets were visited alongside the survey.
- 6.2 **Old Bridge of Douglas**, Claonairigh (LB11524; AS05; see Figure 5), also known as Claonairi Roman Bridge, lies approximately 1.2km to the southeast of An Suidhe substation. The asset comprises the remains of an 18th century bridge on the old road from Inveraray to Tarbert, crossing Douglas Water adjacent to a waterfall. Two tall bridge

abutments survive, both of which are heavily overgrown with moss and vegetation (**Plate 22**). The bridge span no longer survives. The remains of the old road are visible leading to the bridge through the trees. The asset sits within an area of dense, mixed woodland and visibility of the surrounding area is very limited, with no line of sight to the proposed substation. The main setting of the bridge was its function as part of the road, which would have serviced the transport of goods and people around the area. It may have been of particular importance to the nearby woollen mill (LB12946) and Claonairi Laird's House (LB12945). As a Category B Listed Building, the bridge has regional importance, however, the importance of its setting is mainly limited to its relationship with the river, the road which it carried and nearby historic buildings. There is no setting impact anticipated from the proposed development due to the extensive tree cover both around the bridge and in the area between the bridge and substation.

- Auchoish Long Cairn (SM173; CM02; see Figure 6) lies within the Craig Murrail study area approximately 400m west of the proposed substation footprint. The location of the cairn could not be accessed during the survey due to dense woodland coverage (Plate 8), but an assessment was made based on previously known details about the monument (via the Historic Environment Scotland portal) and survey of the surrounding landscape. The cairn is recorded as a Clyde-type chambered long cairn surviving in a forestry clearing. It is recorded as being up to 45m long, 17m wide and 1.6m high. It has a forecourt facing north-northeast with three orthostats marking the façade and three further fallen stones. The monument originates from the Neolithic period and was likely used for communal burial practices over a long period of time.
- The cairn lies on a northwest-facing slope overlooking the Auchoish Burn, although modern forestry plantation currently blocks views from and to the monument. Prior to woodland creation, the cairn would have commanded views along the valley and across to Achnashelloch cairn (WOSAS pin 4145) on the opposite slope, suggesting that wide landscape views were important to its setting, as were its relationships to other monuments. An extensive area of prehistoric rock carvings at Achnabreck is located c.1.5km down the valley from the cairn, as well as two prehistoric standing stones (SM168; SM213), and its position in reference to these was probably also important. In relation to the proposed substation, the cairn lies on the opposite side of a small hill and even with the removal of surrounding forestry, it is possible that views would be limited toward the option footprint and are likely to have been of less importance to its setting (Plate 23).
- Due to the prominent landscape position and importance of relationships between other monuments, the importance of setting to Auchoish Long Cairn is deemed high, however, views to the east (in the direction of the substation) were likely of less importance than views along the Auchoish Burn. The monument is of national importance both due to its well-preserved condition and potential for buried deposits to survive, but also because of its relationship to other significant prehistoric assets in the area. In its currently proposed location the proposed substation is thought to have a low potential to impact the setting of the monument due to the likelihood of limited visibility to the substation and the presence of an existing OHL in that direction. However, if the proposed location of the substation is moved west within the study area there is potential for greater impacts upon the setting of the asset.
- The two Scheduled **Achnabreck prehistoric rock carvings** (SM90006; CM05; SM12957; CM06; see Figure 6) lie approximately 1.7km to the southwest of the proposed Craig Murrail substation and within 100m-300m of the access track. Together they comprise possibly the most extensive and elaborate concentration of prehistoric rock carvings in Scotland, with major groupings of cup-and-ring marks and other grooves (**Plates 24-26**). The carvings are set into natural bedrock outcrops which form large flat slabs and are situated on the lower slopes of the Auchoish Burn and Badden Burn valleys. The function of the carvings is not known but is thought to have ritual or spiritual importance with high significance placed on their landscape position. Although now within forestry plantation, they would have had views along the valley south to Lochgilphead and west to Cairn Baan, where another set of rock carvings are present (SM13211). Two prehistoric standing stones are located nearby (SM168; SM213) and Auchoish Long Cairn is situated further up the valley. The carvings lie within the much wider ritual landscape of Kilmartin Glen, which contains a significant amount of Neolithic and Bronze Age burial monuments.

- 6.7 Views to the proposed development Site are currently masked by extensive forestry plantation, but it is possible that prior to forestry, views would have been limited by the rising ground and small hills and knolls. The position of the rock carvings near the valley base suggests that the areas of settlement and other monuments along the valley were of higher importance to the setting than the higher ground. On this basis and given the reasonable distance between the rock carvings and the proposed substation footprint, the proposed development is thought to have low potential to impact upon the setting of the monument. Although the access track is in much closer proximity, it is also thought to have low potential to impact due to the presence of an existing track which will only undergo minor improvements.
- 6.8 **Stane Alane standing stone** (SM213; CM04; see Figure 6) lies approximately 2km southwest of the proposed Craig Murrail substation footprint. The monument comprises a standing stone of up to 2.4m high, 1m wide and 0.25m thick, which has been built into a turf and stone dyke running along the side of an overgrown farm track between woodlands on the northeast and Achnabreck cemetery on the southwest (**Plate 27**). On the date of survey, high bracken obscured the lower half of the monument. The stone likely originates from the Neolithic or Bronze Age periods but its incorporation into a later boundary indicates re-use of the monument in the post-medieval period. It is not known if the stone still stands in its original position, however, it is unlikely to have been moved far. Its re-use in later times suggests that it held importance for people over a long time span, even though its original function and meaning may have changed.
- 6.9 Standing stones are generally highly visible monuments, usually placed in important landscape positions to mark routeways or boundaries or to reference rituals, other monuments, or astronomical events. As such, the setting of Stane Alane within the Badden Burn valley has high importance. It was likely associated with another standing stone (SM168) at Achnabreck, now fallen, which is positioned along the same road. Wider reference may have also been made to the prehistoric rock carvings and cairns discussed above. The importance of the setting in relation to the current development proposal is thought to be low because, although woodland currently blocks line of sight, intervisibility between the substation is likely to be limited by rising ground. The stone's location near the valley base also suggests that it was an important marker along the valley routeway and that it had less significance in relation to the higher ground. There is low potential for the proposed development to impact upon the setting of the standing stone.
- Brainport Bay stone alignments and quern quarries (SM5283; CR07; see Figure 7) lie approximately 2.4km to the southeast of the proposed Crarae substation footprint. The monument comprises a number of quern quarrying sites associated with alignments of standing stones which can be linked to astronomical events. The different elements of the monument lie within a wooded area around Brainport Bay and are in places heavily overgrown by trees, bracken, and other vegetation (Plate 28). The main function of the monument was for industrial artefact creation, with previous excavations also uncovering the presence of an ironworking hearth, however, it likely also had important ceremonial significance due to the astronomical alignments. As such, the relationship between the different elements of the monument was of high importance to its setting, with the surrounding landscape possibly holding lesser significance.
- 6.11 Currently due to extensive forestry cover, there is no intervisibility between the monument and the Crarae substation Site. Prior to forestry, visibility to the area would have been limited by steep hillsides and was likely of low importance to the monument's setting. The presence of existing OHL pylons in the area also means that the installation of the substation will not significantly alter the current landscape views from the asset. The potential impact of the development on this monument is thought to be, at most, negligible.
- 6.12 Crarae Lodge long cairn (SM2310; CR08; see Figure 7) lies approximately 2.3km east of the proposed Crarae substation footprint. The asset comprises the remains of a Neolithic chambered cairn which has been later built into the designed garden landscape of Crarae Garden (CR09) (Plate 29). The cairn is a Clyde-type measuring up to 38m by 22m across, with an orthostat façade at the northeast side which is set into a section of drystone walling (which is a modern reconstruction). Previous excavation revealed the presence of both inhumation and cremation burials within the chamber. The cairn sits centrally within a well-maintained lawn, with several trees growing around the edges which partly obscure the monument. Its original function would have been as a burial

monument, possibly used over a considerable time span, with later 19th-20th century importance as a historical feature within a forest garden.

- As a burial monument, visibility over the landscape would have been key to its setting. In this case, the cairn sits on the south side of Crarae Burn, near the coast at Crarae point. A second cairn, known as Fairy Knowe (WoSAS pin 4595) lies on the opposite side of the stream and would have been clearly intervisible. Both cairns would have had wide views over Loch Fyne, suggesting that were designed to be seen from the water, which would have been a major routeway. Steep slopes lie to the north and west of the cairns and would have afforded limited views in those directions. Currently, the cairn sits within a forest garden and has limited views beyond the immediate lawn area in which it sits. There is no current visibility to the proposed substation and in the event of tree felling, steep ground would still block most of the line of sight. As such, the development is thought to have the potential to have, at most, a negligible impact on the setting of the monument.
- 6.14 **Crarae Garden** (GDL00118; CR09; see Figure 7) lies approximately 1.6km east of the proposed Crarae substation footprint. It comprises 126 acres of designed woodland gardens and meadows laid out in the 20th century around the existing 19th century designed landscape of Crarae Lodge (**Plate 30**). As a designed garden, the main function is recreational, particularly in relation to the natural beauty of the area. The garden, which is managed and maintained by the National Trust for Scotland, lies on the coast of Loch Fyne, affording wide views along the loch, and extends inland along the Crarae Burn valley, where its woodland setting is of high importance. It is bordered by steep hillsides to the northeast and southwest, which mostly block intervisibility between the proposed substation. The proposed development is thought to have the potential to have, at most, a negligible impact on the setting and character of the designed landscape.

7 CONCLUSION AND RECOMMENDATIONS

7.1 Direct impacts

- 7.1.1 Potential impacts on known or unknown buried archaeological remains which may survive within the Site relate to the possibility of disturbing, removing or destroying *in situ* remains and artefacts during demolition and ground-breaking works (including excavation, construction and other works) associated with the proposed developments.
- 7.1.2 At An Suidhe, there is high potential for direct impact upon asset ASO1, the remains of a drystone dyke that ran partly across the study area. Construction works may necessitate the partial or complete removal of the asset. In the first instance, avoidance of the monument with a 5m buffer zone is the preferred mitigation, however if this is not possible, recording of the structure prior to its removal may be required under archaeological evaluation or watching brief conditions. There is also potential for minor direct impacts to other drystone walls ASO2-03 during access track improvements. The impact to these walls overall is considered to be relatively low due to the low significance of the monument type and the extensive remains of the walls that will be unaffected. No impact is anticipated for drystone wall ASO4. The general ground conditions of the area have low potential for the survival of buried archaeological remains, except possibly along stream courses where the ground has been less disturbed by forestry planting and felling.
- 7.1.3 At Craig Murrail, there is medium potential for direct impacts upon two assets within the study area: Auchoish long cairn (CM02), a Scheduled Monument of national significance, and a shieling (CM03). Based on the current proposed footprint for the substation, direct disturbance of the assets should be avoidable, however, there is potential for impacts from associated works related to access tracks or tree felling. It is recommended that a minimum 20m buffer zone is maintained around these assets and that construction works avoid the northwest-facing slope where the cairn is situated to avoid impact to its wider setting. No impact is anticipated for cupmarked stone CM01, which lies alongside the access track, however, due to its proximity to access track demarcation of a 20m buffer zone is recommended during improvement works. The general ground conditions of the study area have low potential for the survival of buried archaeological remains due to the presence of forestry plantation and felling, however, it is recommended that any groundbreaking works on the northwest-facing slope (near the cairn) are subject to watching brief due to the potential presence of significant prehistoric archaeology.
- 7.1.4 At Crarae, there is high potential for direct impact upon the shieling at CR06, which lies within the proposed substation footprint. Construction works may require the complete removal of the asset, in which case a programme of archaeological evaluation and excavation would be required in order to record the asset and any associated buried remains. There is also medium potential for impacts to standing stone CR10 which lies within the wider study area and it is recommended that a buffer zone of 10m is demarcated around the asset. Potential for direct impacts to assets within the area of land that was inaccessible during this survey also exists. It is recommended that this area is surveyed prior to construction works commencing to allow an appropriate mitigation strategy to be put in place. The majority of ground conditions within the study area have low potential for the survival of buried archaeological remains due to the presence of forestry plantation and felling. Along the access routes to Crarae, two bridges (CR03 & CR05) will be directly impacted by track improvement works. These bridges are of relatively recent date and the significance of the impacts would be low. There is low potential for impacts to other known assets along the routes, however, depending on the scope of track improvements, it may be necessary to demarcate buffer zones of 10m around the post-medieval structures.
- 7.1.5 At Crossaig North, no assets were identified within the substation footprint or OHL tie-ins study area, however, the majority of the area was inaccessible due to dense tree cover. The ground conditions of predominantly mature forestry plantation suggest low potential for the survival of buried archaeological remains. Along the access routes to Crossaig North, there is high potential for direct impact to a post-medieval settlement asset at Deucheran Mor (CN02) which was reportedly buried underneath the previous forestry track turning circle. Track improvement works may disturb buried remains and an archaeological watching brief is recommended during any groundbreaking in this area. There is low potential for impact to other known assets along the routes, however, depending on the scope of track improvements, it may be necessary to demarcate buffer zones around assets (20m around prehistoric sites; 10m around the post-medieval sites; 5m around dykes).

7.2 Setting impacts

- 7.2.1
- 7.2.2 At An Suidhe, no significant impacts on the setting of heritage assets within the wider landscape have been identified by this assessment.
- 7.2.3 At Craig Murrail, there is medium potential for the setting of Auchoish long cairn to be impacted, depending on the position of the final substation footprint. The situation of the cairn in relationship to Auchoish Burn valley and other prehistoric monuments in the vicinity is of high importance to its setting, and if this relationship is impacted by the proposed substation it would have a negative effect on the understanding of the prehistoric landscape. As it stands, the substation footprint lies to the east of this and in this position would only have a low impact on the setting of the asset. Other nearby designated assets, Achnabreck rock carvings and Stane Alane, also have low potential for their setting to be impacted by the development due to their distance from the Site and lack of intervisibility.
- 7.2.4 At Crarae, no significant impacts on the setting of heritage assets within the wider landscape have been identified by this assessment.
- 7.2.5 At Crossaig North, no significant effects on the setting of heritage assets within the wider landscape have been identified by this assessment.

8 REFERENCES

British Geological Society (BGS). 2021. Geology of Britain Viewer. Available: http://mapapps.bgs.ac.uk/geologyofbritain/home.html (Accessed 18/10/2021)

Chartered Institute for Archaeologists (CIfA). 2020. Standard and guidance for field evaluation https://www.archaeologists.net/sites/default/files/CIfAS%26GFieldevaluation 3.pdf (Accessed 18/10/2021)

Environmental Resource Management (ERM). 2021. An Suidhe, Craig Murrail, Crarae, and Crossaig North proposed 275 kV Substations Archaeological Walkover Survey, Written Scheme of Investigation. Unpublished report.

Historic Environment Scotland (HES). 2021. Historic Environment Portal. https://portal.historicenvironment.scot/ (Accessed 18/10/2021)

West of Scotland Archaeology Service (WOSAS). 2021. Historic Environment Record. http://www.wosas.net/index.html (Accessed 18/10/2021)



Plate 1: Landscape view of An Suidhe study area, facing northwest



Plate 2: Landscape view of An Suidhe study area, facing northwest



Plate 3: Overgrown drystone dyke ASO1, facing northwest



Plate 4: Landscape view of An Suidhe OHL tie-in, facing northeast



Plate 5: Overgrown drystone dyke AS03, facing southwest



Plate 6: Landscape view of Craig Murrail, facing southwest



Plate 7: Landscape view of Craig Murrail, facing northwest



Plate 8: Location shot of Auchoish cairn (CM02) and shieling (CM03), showing dense forestry, facing southwest



Plate 9: Location shot of cup-marked stone CM01, facing east



Plate 10: Landscape view of Crarae and location of shieling CR06 in forestry, facing southwest



Plate 11: Location of standing stone CR10, facing northeast



Plate 12: Location of possible settlement asset CR01, facing east $\,$



Plate 13: Location of possible settlement asset CR02, facing north



Plate 14: Location of settlement asset CR04, facing southwest



Plate 15: Location of bridge CR03, facing southwest



Plate 16: Location of bridge CR05, facing northwest



Plate 17: Landscape view of Crossaig North, facing northwest



Plate 18: Landscape view of Crossaig North OHL tie-in, facing northwest



Plate 19: Location of possible settlement CN01, facing southwest



Plate 20: Location of settlement asset CN02 under turning circle, facing northeast



Plate 21: Landscape view of Braids settlement, facing southwest



Plate 22: Record shot of Old Bridge of Douglas AS05, facing southeast



Plate 23: Approximate view from Auchoish cairn CM02 towards substation, facing northeast



Plate 24: Location shot of Achnabreck rock carvings CM05, facing southeast



Plate 25: Record shot of cup-and-ring marked rock CM05, facing northeast



Plate 26: Landscape condition around Achnabreck rock carvings CM05-06, facing north



Plate 27: Location shot of Stane Alane standing stone CM04, facing southeast



Plate 28: Landscape view of Brainport Bay asset CR07 looking towards the substation, facing northwest



Plate 29: Record shot of Crarae Lodge long cairn CR08, facing southwest



Plate 30: Record shot of Crarae Garden CR09, facing northwest

An Suidhe, Craig Murrail, Crarae, and Crossaig North proposed 275kV Substations, Argyll, Archaeological Walkover Survey Report Appendices

Appendix 1: Asset Gazetteer

Asset No.	Asset Type	Asset Name	WOSAS Pin	Survey Notes	Period	Easting	Northing
AS01	Wall	Droman Dubh	ı	Upstanding remains of a drystone wall, overgrown with moss and bracken. The wall stands to c.1.2m high and 0.6m wide. The main section is aligned NW-SE, with another possible section running NE downslope to the river. May be part of a wider complex of field boundaries joining with ASO2 and ASO3.	Post- medieval	205016	705447
AS02	Wall	Maol Achadh	54021	Upstanding remains of a drystone wall, overgrown with moss and vegetation. The wall stands to c.1.2m high and 0.6m wide. The main section is aligned NE-SW, and likely joins with ASO1 at the NE to form part of a wider complex of field boundaries.	Post- medieval	204834	705087
AS03	Wall	Killean	54020	Upstanding remains of a drystone wall, overgrown with moss and vegetation. The wall stands to c.1.2m high and 0.6m wide. The main section is aligned NE-SW, and likely joins with ASO1 at the NE to form part of a wider complex of field boundaries.	Post- medieval	204853	704817
AS04	Wall	Easan Tuim Riabhaich	54019	Upstanding remains of a drystone wall, overgrown with moss and vegetation. The wall stands to c.1.2m high and 0.6m wide. The main section is aligned NNW-SSE, and likely joins with ASO2 and ASO3 to the N to form part of a wider complex of field boundaries.	Post- medieval	204426	704233
AS05	Bridge	Old Bridge of Douglas, Claonairigh - LB11524	20120	Two bridge abutments survive, one on either side of the river. Both are heavily overgrown by trees, moss, and other vegetation, and it is difficult to discern any architectural features. The remains of an old road leading to the NW is visible on the N side of the river. The whole area is within mature deciduous forest on the S side of the A83 road.	Post- medieval	205903	704815
CM01	Cup- marked stone	Achnabreck	54116	Cup-marked rock panel located c.10-20m on the S side of the access track. The site is located in an area of dense vegetation and mixed woodland and is not visible from the track.	Prehistoric	185700	690900
CM02	Long Cairn	Auchoish Long Cairn - SM173	4151	The site of a Scheduled chambered cairn is recorded within the study area, to the W side of the proposed substation footprint. The site could not be accessed due to dense forestry in the surrounding area. Aerial imagery suggests the cairn survives within an open clearing in the forest.	Prehistoric	187038	691120

Asset No.	Asset Type	Asset Name	WOSAS Pin	Survey Notes	Period	Easting	Northing
CM03	Shieling	Auchoish	53820; 59167	The site of a shieling is recorded alongside Auchoish long cairn. The site could not be accessed due to dense forestry in the surrounding area. Aerial imagery suggests the shieling survives within an open clearing in the forest nearby CM02.	Post- medieval	187049	691104
CM04	Standing Stone	Stane Alane - SM213	3973	A standing stone c.2.5m high, standing next to a farm track on the N side of Achnabreck cemetery. The stone is surrounded by bracken which obscures the lower half. Dense woodland shields the NE side of the monument.	Prehistoric	185625	689935
CM05	Cup- marked stone	Achnabreck prehistoric rock carvings - SM90006	4142; 4143	Several outcrops of flat bedrock with prehistoric cup and ring markings. The site lies alongside a woodland path and is fenced off and regularly maintained, though there is some grass and moss coverage in places. The surrounding landscape is predominantly wooded.	Prehistoric	185570	690690
CM06	Cup- marked stone	Achnabreck prehistoric rock carvings - SM12957	61986	An outcrop of bedrock with prehistoric cup and ring markings. The site was not located due to its location within dense woodland. It lies close to CM05.	Prehistoric	185566	690814
CR01	Structure; Croft	Dippin Burn	44902; 59048	The site of a structure/croft is located close to the access track near the bridge over Dippin Burn. The area is heavily overgrown with bracken, grass, and trees, and no remains of the site were visible during survey.	Post- medieval	188640	691000
CR02	Buildings; Croft; Settlement	Craigans	15552; 53815; 59043	The sites of several possible buildings and ruins are located c.20-25m on the SE side of the access track. The track runs along the base of a steep mound and is wooded on both sides at this location. No remains of the sites were visible during survey.	Post- medieval	190613	694107
CR03	Bridge	River Add	59618	Bridge constructed from concrete abutments and metal frame with surface of wood and gravel over which the main access track crosses. Appears to be of relatively recent construction and in modern use.	Modern	191146	694716

Asset No.	Asset Type	Asset Name	WOSAS Pin	Survey Notes	Period	Easting	Northing
CR04	Settlement	Tunns	58560; 15536	Upstanding ruinous remains of a barn/steading associated with a post-medieval settlement at Tunns are located c.10-15m from the access track on the W side. The main structure stands to roof height, although no roof survives, and has smaller attached structures on the W side. There is evidence that other structures, now demolished, were previously attached. The site lies in open ground underneath an OHL route and is overgrown with high grasses and other vegetation both inside and out.	Post- medieval	192070	695370
CR05	Bridge	Tunns	59612	Bridge constructed from concrete abutments and metal frame with surface of wood and gravel over which the main access track crosses. Appears to be of relatively recent construction and in modern use.	Modern	192634	695378
CR06	Shieling	Feorlin	59439	Remains of a shieling are recorded within the proposed substation footprint, but were inaccessible due to dense forestry. Aerial imagery suggests it survives within an open clearing in the forest.	Post- medieval	196123	697550
CR07	Stone alignments and quern quarries	Brainport Bay stone alignments and quern quarries - SM5283	12093; 12094; 4611; 4596; 4601	The Oak Bank alignment was visited and found to be under thick vegetation of high grasses and bracken within a larger wooded area. The monument was not visible.	Prehistoric	197412	695270
CR08	Long Cairn	Crarae Lodge Long Cairn - SM2310	4609	Remains of a chambered cairn situated within Crarae Garden. It is mostly grass-covered, with surrounding trees and lawns and has likely been altered to incorporate it into the garden. There are a set of upright standing stones at the east side, with low sections of coursed drystone wall on either side which may be later additions.	Prehistoric	198602	697289
CR09	Garden	Crarae Garden GDL00118	-	A designed woodland garden featuring several rare Himalayan plants and unusual species. The gardens cover an extensive area and are well-maintained and managed by the NTS.	19th / 20th Century	198231	697803
CR10	Standing stone	Feorlin	-	A standing stone of unknown date stood on the NW side of a forestry track. The stone was c.1.6m high and 1.2m wide and had some moss coverage.	Unknown	196119	697144
CN01	Farmstead; Shieling; Croft	Deucheran Beag	21307; 58355	The site of a post-medieval farmstead is recorded as being close to the NW side of the access track. The area is heavily overgrown with trees and vegetation and no remains of the site were visible from the track during survey.	Post- medieval	177925	643569

Asset No.	Asset Type	Asset Name	WOSAS Pin	Survey Notes	Period	Easting	Northing
CN02	Settlement; Sheepfold	Deucheran Mor	21308; 58359	The remains of a post-medieval settlement and sheepfold are recorded as having been buried under a forestry track turning circle. No remains of the site were visible during survey, but could be preserved below the road.	Post- medieval	177686	643337
CN03	Shieling	Allt Deucheran	58350; 21304	The site of two possible shieling huts is located on the W side of the access track. No remains of the site were visible from the track during survey.	Post- medieval	176361	643216
CN04	Dyke	Braids	69214; 69220; 69222	The remains of three dykes are recorded on the SE side of the access track at Braids. The northern dyke was visible as a bracken covered turf and stone bank alongside a forestry plantation. The edge of the dyke lies alongside the access track bank.	Post- medieval	171924	645055

Appendix 2: List of Survey Photographs

Photo No.	Asset No.	Description	Direction Facing	Date
1	-	Landscape view of An Suidhe	NE	04/10/2021
2	-	Landscape view of An Suidhe	NNW	04/10/2021
3	-	Landscape view of An Suidhe OHL tie-in	NE	04/10/2021
4	-	Landscape view of An Suidhe OHL tie-in	E	04/10/2021
5	-	Landscape view of An Suidhe, showing end of Tom a' Challtuinne ridge	W	04/10/2021
6	-	Landscape view of An Suidhe, showing end of Tom a' Challtuinne ridge	SW	04/10/2021
7	AS01	Record shot of drystone wall	NW	04/10/2021
8	AS01	Record shot of drystone wall	NW	04/10/2021
9	-	Landscape view of An Suidhe	NW	04/10/2021
10	-	Landscape view of An Suidhe	NNW	04/10/2021
11	-	Landscape view of An Suidhe	NNW	04/10/2021
12	-	Landscape view of An Suidhe	N	04/10/2021
13	AS03	Record shot of drystone wall	WSW	04/10/2021
14	AS04	Record shot of drystone wall	SW	04/10/2021
15	AS05	Record shot of Old Bridge of Douglas LB11524	SSW	04/10/2021
16	AS05	Record shot of Old Bridge of Douglas LB11524	SE	04/10/2021
17	AS05	View from Old Bridge of Douglas LB11524, looking towards An Suidhe substation	NW	04/10/2021
18	CM04	Record shot of Stane Alane SM213	E	05/10/2021
19	CM04	Record shot of Stane Alane SM213, looking towards Craig Murrail substation	NE	05/10/2021
20	CM04	Record shot of Stane Alane SM213	SE	05/10/2021
21	-	Record shot of Achnabreck fallen standing stone SM168	SW	05/10/2021
22	-	Record shot of Achnabreck fallen standing stone SM168	SW	05/10/2021
23	CM05	Record shot of Achnabreck prehistoric rock art panels SM90006	N	05/10/2021
24	CM05	Record shot of Achnabreck prehistoric rock art panels SM90006	N	05/10/2021
25	CM05	View from Achnabreck rock carvings looking towards Craig Murrail substation	E	05/10/2021

Photo No.	Asset No.	Description	Direction Facing	Date
26	CM05	Record shot of Achnabreck prehistoric rock art panels SM90006	NE	05/10/2021
27	CM05	Record shot of Achnabreck prehistoric rock art panels SM90006	NE	05/10/2021
28	CM05	Record shot of Achnabreck prehistoric rock art panels SM90006	SE	05/10/2021
29	CM05	Record shot of Achnabreck prehistoric rock art panels SM90006	SE	05/10/2021
30	CM06	Location shot of Achnabreck rock carvings SM12957	N	05/10/2021
31	CM05	Record shot of Achnabreck prehistoric rock art panels SM90006	SE	05/10/2021
32	CM01	Location shot of Achnabreck cup-marked stone from access track	E	05/10/2021
33	-	Landscape view of Craig Murrail (north side)	SE	05/10/2021
34	-	Landscape view of Craig Murrail (north side)	S	05/10/2021
35	-	Landscape view of Craig Murrail (north side)	SW	05/10/2021
36	CM02	Location shot of Auchoish long cairn SM173	SW	05/10/2021
37	CM02	Views from approximate location of Auchoish long cairn SM173 looking towards substation	ENE	05/10/2021
38	CM02	Views from approximate location of Auchoish long cairn SM173 looking towards substation	ENE	05/10/2021
39	CM02	Views from approximate location of Auchoish long cairn SM173 looking towards substation	ENE	05/10/2021
40	CM02	Views from approximate location of Auchoish long cairn SM173 looking towards substation	E	05/10/2021
41	-	Landscape view of Craig Murrail (east side)	NW	05/10/2021
42	-	Landscape view of Craig Murrail (east side)	WNW	05/10/2021
43	-	Landscape view of Craig Murrail (east side)	W	05/10/2021
44	CR01	Location shot of Dippin Burn structures from access track	W	05/10/2021
45	CR01	Location shot of Dippin Burn structures from access track	E	05/10/2021
46	CR02	Location shot of Craigans buildings from access track	N	05/10/2021

Photo No.	Asset No.	Description	Direction Facing	Date
47	CR03	Location shot of bridge over River Add from access track	SW	05/10/2021
48	CR04	Record shot of structure at Tunns from access track	SSW	05/10/2021
49	CR04	Record shot of structure at Tunns from access track	WSW	05/10/2021
50	-	Landscape view looking towards Feorlin and Crarae substation	E	05/10/2021
51	CR05	Location shot of bridge over River Add tributary from access track	NNW	05/10/2021
52	CR07	View over Brainport Bay stone alignment/quern quarry (Oak Bank alignment) SM5283, looking towards Crarae substation	NW	05/10/2021
53	CR08, CR09	Record shot of Crarae Long Cairn SM2310 within Crarae Garden GLD00118, looking towards Crarae substation	WNW	05/10/2021
54	CR08, CR09	Record shot of Crarae Long Cairn SM2310 within Crarae Garden GLD00118	SW	05/10/2021
55	-	Landscape view of access road leading to Crossaig substation	NE	06/10/2021
56	-	Location shot of OHL tie-in on S side of Crossaig	NNW	06/10/2021
57	-	Record shot of tree-fall along OHL tie-in route on S side of Crossaig	NNW	06/10/2021
58	-	Landscape view of Crossaig substation location	NW	06/10/2021
59	-	Landscape view of Crossaig substation location	NW	06/10/2021
60	-	Landscape view of Crossaig substation location	NW	06/10/2021
61	-	Landscape view of Crossaig substation location	NW	06/10/2021
62	-	Landscape view of Crossaig substation location	N	06/10/2021
63	-	Landscape view of Crossaig substation location	NW	06/10/2021
64	CN01	Location shot of Deucheran Beag settlement from access track	SW	06/10/2021
65	CN02	Location shot of Deucheran Mor settlement from access track	SW	06/10/2021
66	CN02	Location shot of Deucheran Mor settlement from access track	NE	06/10/2021
67	-	Landscape view overlooking access track and valley containing shielings	S	06/10/2021
68	-	Landscape view overlooking Braids settlement	SW	06/10/2021

Photo No.	Asset No.	Description	Direction Facing	Date
69	SM3179	View towards Killean fort SM3179 located across the river from the access track	SE	06/10/2021
70	-	View towards possible church site at Kilmory from access track	NNW	06/10/2021
71	-	Landscape view of Crarae substation site	SW	07/10/2021
72	-	Landscape view of Crarae substation site	SW	07/10/2021
73	-	Landscape view of Crarae substation site	SSW	07/10/2021
74	-	Landscape view of Crarae substation site	SSE	07/10/2021
75	-	Landscape view of Crarae substation site	SE	07/10/2021
76	-	Landscape view of Crarae substation site	SE	07/10/2021
77	-	Landscape view of Crarae substation site	S	07/10/2021
78	CR10	Record shot of standing stone	WNW	07/10/2021
79	CR10	Record shot of standing stone	NNE	07/10/2021

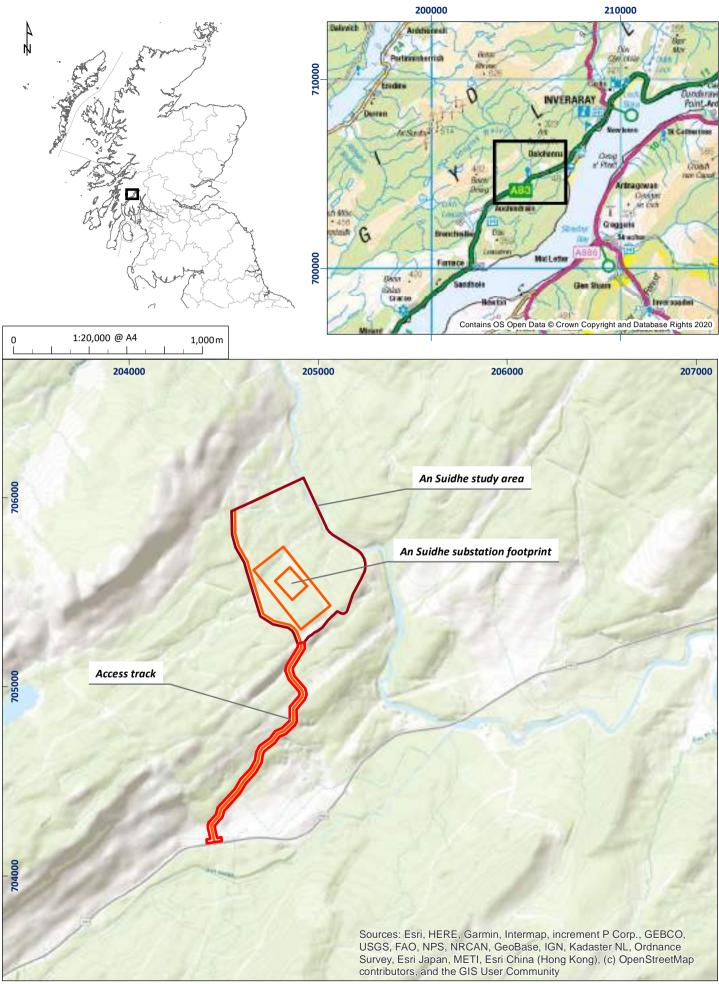


Figure 1: An Suidhe location

04/26020/REP/01/01

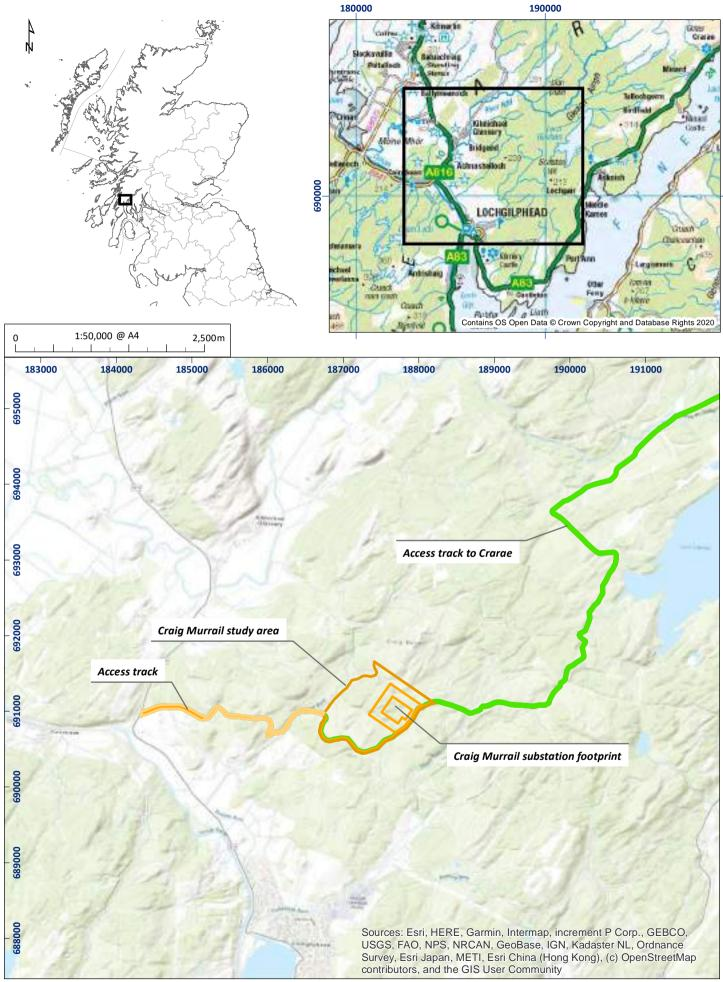


Figure 2: Craig Murrail location

04/26020/REP/02/01

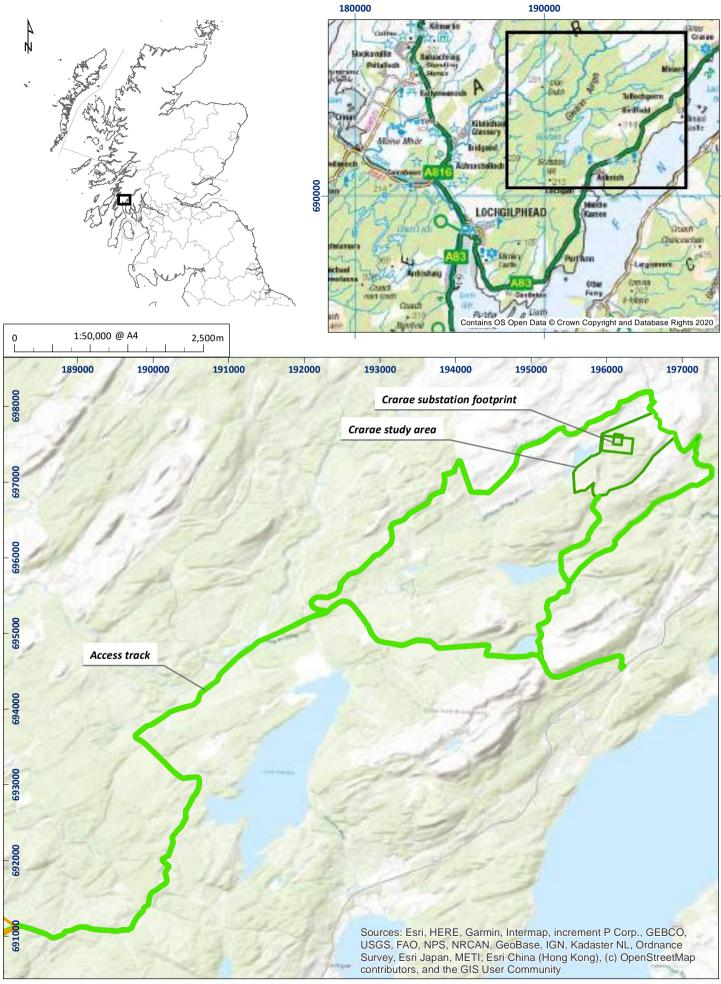


Figure 3: Crarae location

04/26020/REP/03/01

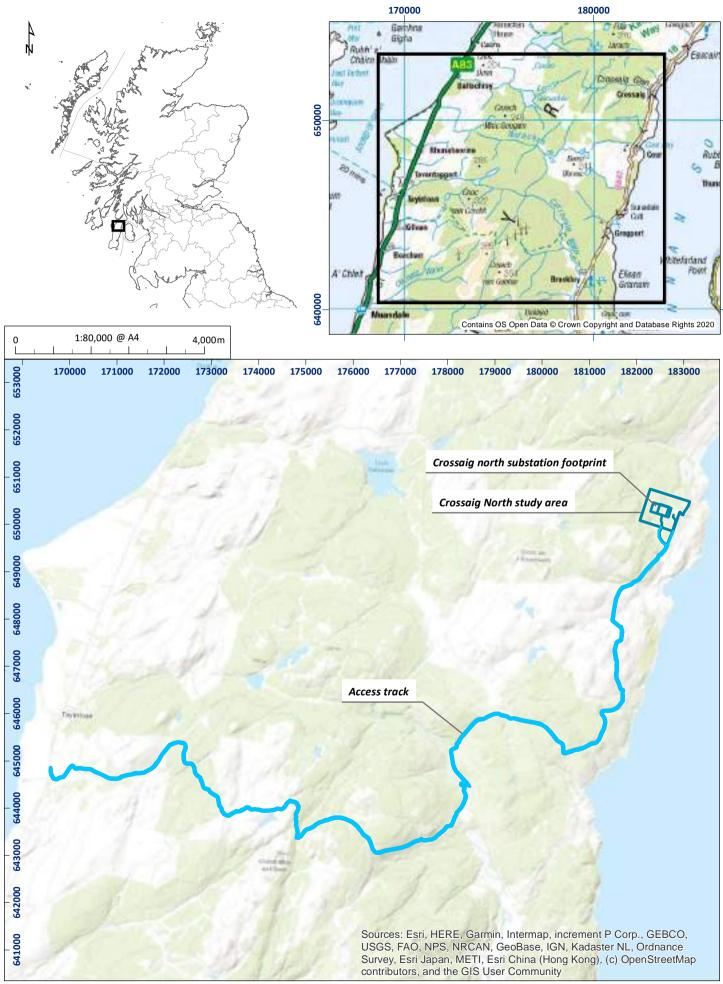


Figure 4: Crossaig North location

04/26020/REP/04/01

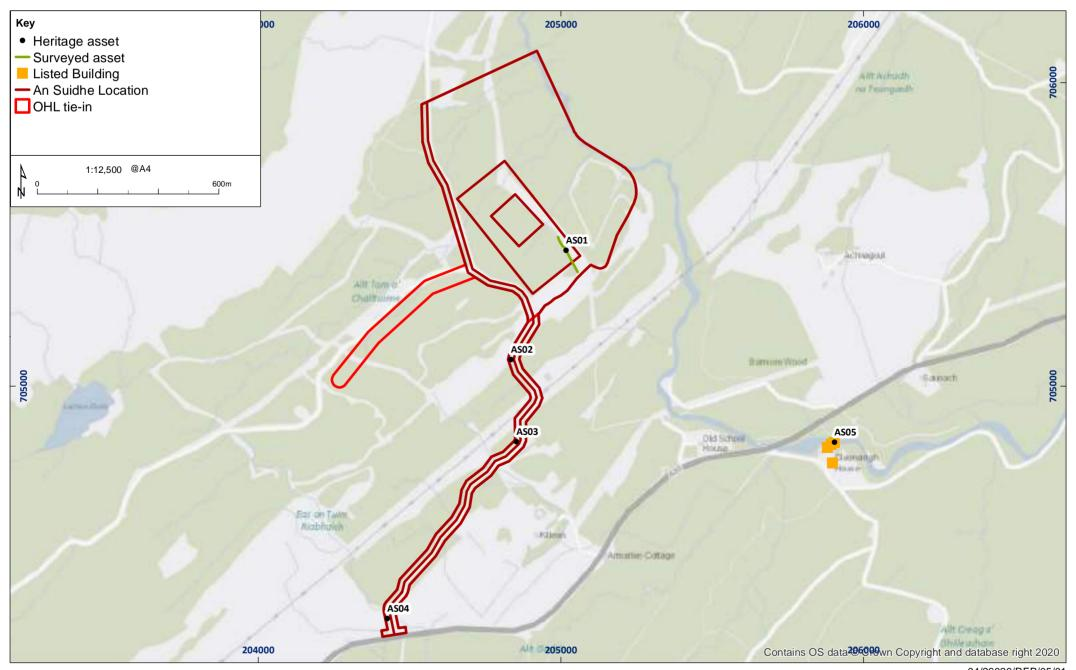


Figure 5: An Suidhe survey results

04/26020/REP/05/01

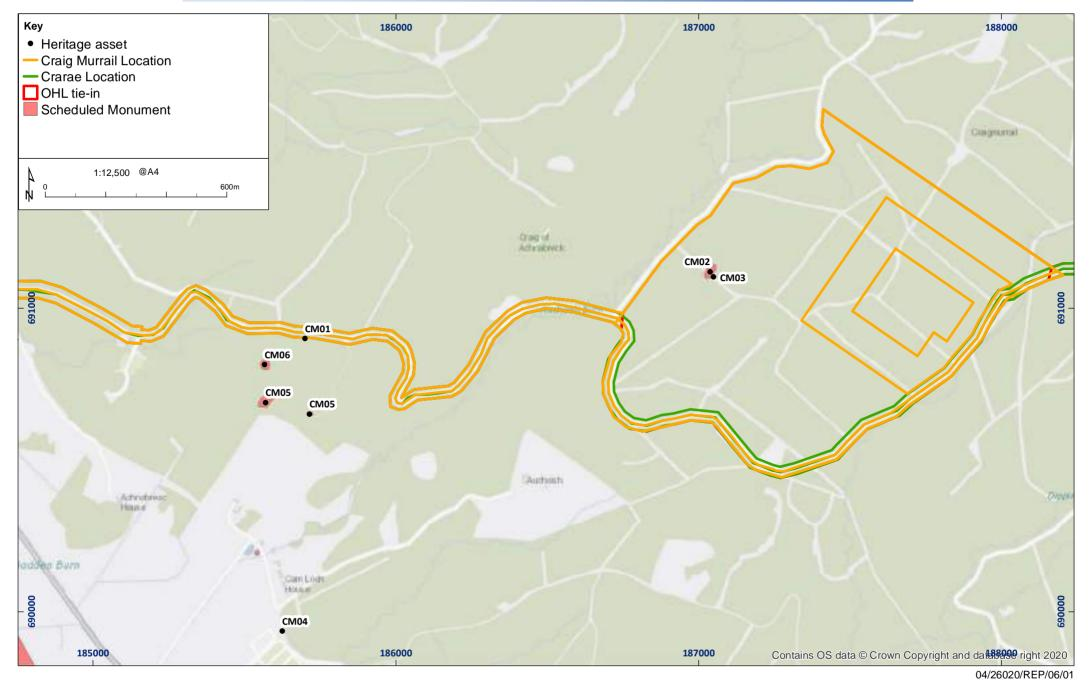


Figure 6: Craig Murrail survey results

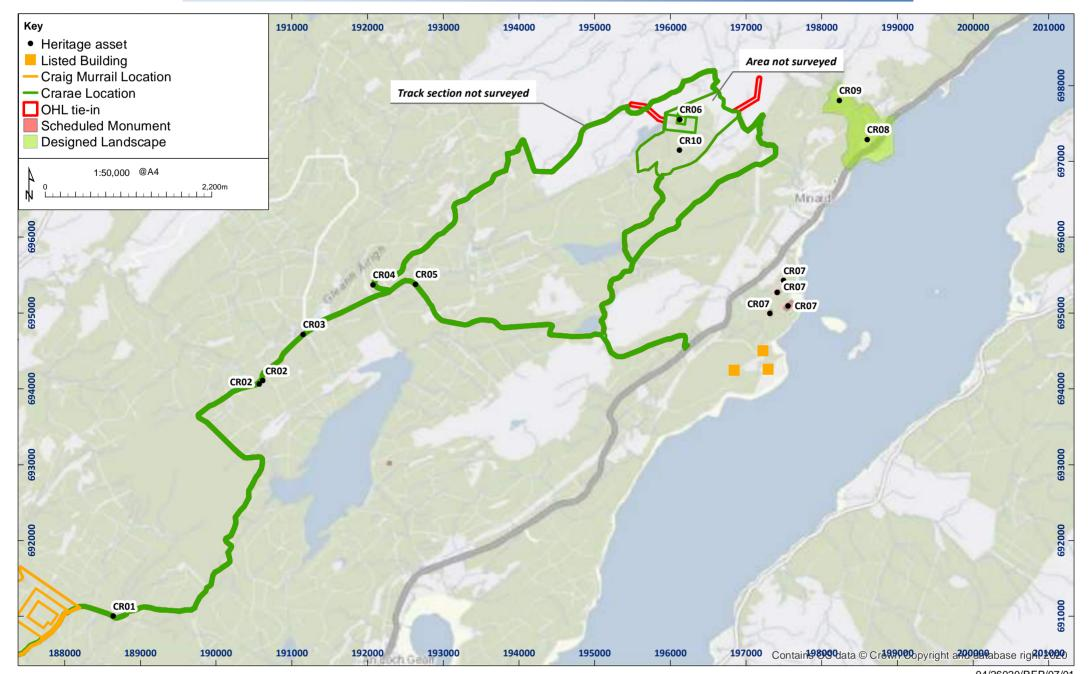


Figure 7: Crarae survey results

04/26020/REP/07/01

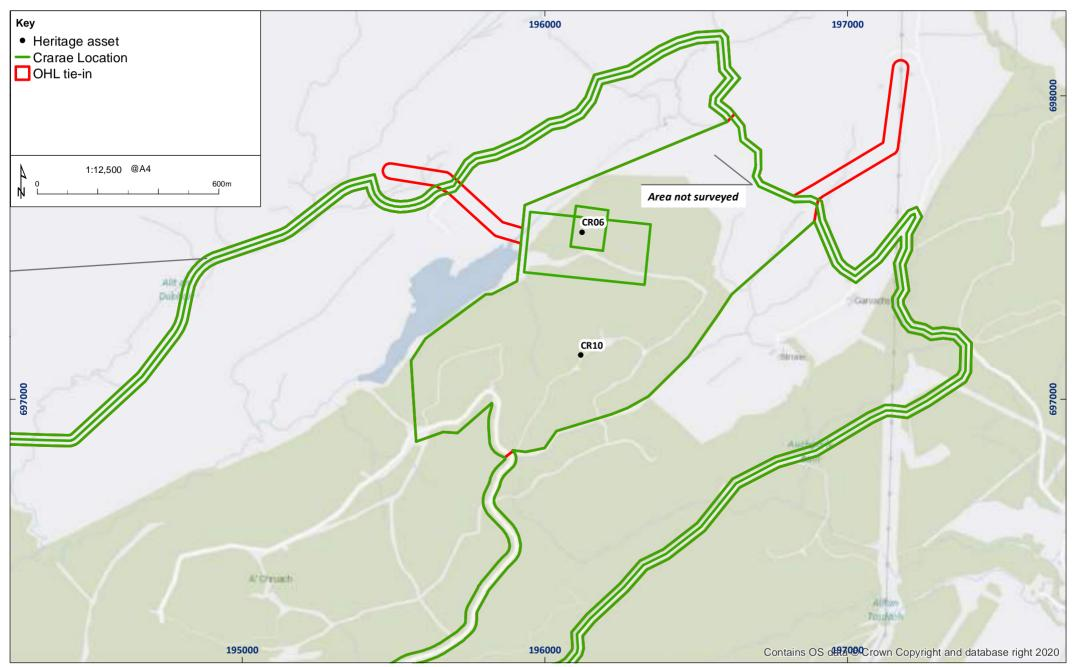


Figure 8: Crarae substation showing archaeological assets

04/26020/REP/08/01



Figure 9: Crarae access track showing archaeological assets

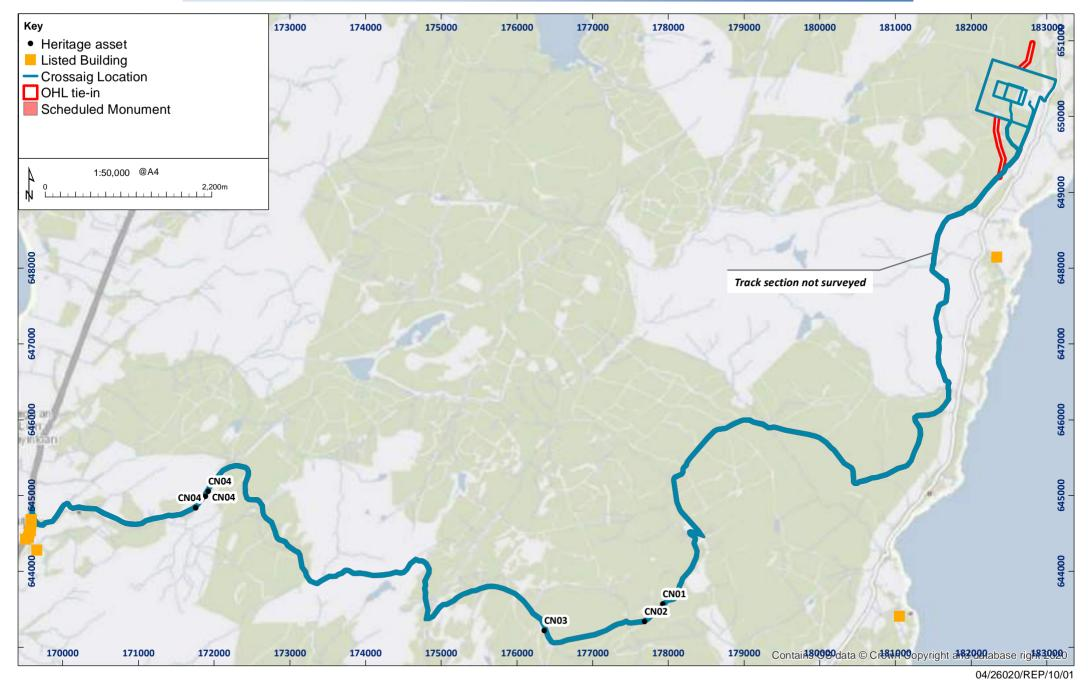



Figure 10: Crossaig North survey results





AOC Archaeology Group, Edgefield Industrial Estate, Edgefield Road, Loanhead EH20 9SY tel: 0131 555 4425 | fax: 0131 555 4426 | e-mail: edinburgh@aocarchaeology.com