

Hurlie red line boundary (tracks removed)

Figure: 8.5





OS reference:381838 E 785382 NAOD (Above Ordnance Datum):101.39 mDirection of view:300°Horizontal field of view:90° (cylindrical projection)

Vertical field of view:	27°
Image Enlargement Factor:	96%
Paper size:	841 x 297 mm (half A1)
Correct printed image size:	820 x 250 mm

Camera:	NIKON D750
Lens:	Nikkor AF 50mm f/1.8D
Camera height:	1.5 m (above AOD)
Date and time:	30/11/2023 09:22

Data Sources: Topography to inform AOD heights: 50cm National DTM (2020), Environment Agency. 3D model informed by Site option layouts and development height parameters provided by Burns and Mcdonnell in Revit (.rvt) format on 23/08/24. SSEN Fiddes Hurlie Substation: Visualisations Figure 8.5a Viewpoint 2: Nether Wyndings






OS reference: 381838 E 785382 N AOD (Above Ordnance Datum): 101.39 m Direction of view: 300° Horizontal field of view: 90° (cylindrical projection)

Vertical field of view:	27°
Image Enlargement Factor:	96%
Paper size:	841 x 297 mm (half A1)
Correct printed image size:	820 x 250 mm

Camera:	NIKON D750
Lens:	Nikkor AF 50mm f/1.8E
Camera height:	1.5 m (above AOD)
Date and time:	30/11/2023 09:22

Data Sources: Topography to inform AOD heights: 50cm National DTM (2020), Environment Agency. 3D model informed by Site option layouts and development height parameters provided by Burns and Mc-donnell in Revit (.rvt) format on 23/08/24.

Extent of proposed substation



SSEN Fiddes Hurlie Substation: Visualisations Figure 8.5b Viewpoint 2: Nether Wyndings





OS reference: 381838 E 785382 N AOD (Above Ordnance Datum): 101.39 m Direction of view: 300° Horizontal field of view: 53.5° (planar projection)

Vertical field of view:	18.2°
Image Enlargement Factor:	150%
Paper size:	841 x 297 mm (half A1)
Correct printed image size:	820 x 260 mm

Camera:	NIKON D750
Lens:	Nikkor AF 50mm f/1.8E
Camera height:	1.5 m (above AOD)
Date and time:	30/11/2023 09:22

Data Sources: Topography to inform AOD heights: 50cm National DTM (2020), Environment Agency. 3D model informed by Site option layouts and development height parameters provided by Burns and Mc-donnell in Revit (.rvt) format on 23/08/24.

SSEN Fiddes Hurlie Substation: Visualisations Figure 8.5c Viewpoint 2: Nether Wyndings






OS reference: 381838 E 785382 N AOD (Above Ordnance Datum): 101.39 m Direction of view: 300° Horizontal field of view: 90° (cylindrical projection)

Vertical field of view:	27°
Image Enlargement Factor:	96%
Paper size:	841 x 297 mm (half A1)
Correct printed image size:	820 x 250 mm

Camera:	NIKON D750
Lens:	Nikkor AF 50mm f/1.8E
Camera height:	1.5 m (above AOD)
Date and time:	30/11/2023 09:22

Data Sources: Topography to inform AOD heights: 50cm National DTM (2020), Environment Agency. 3D model informed by Site option layouts and development height parameters provided by Burns and Mc-donnell in Revit (.rvt) format on 23/08/24.

Extent of proposed substation



SSEN Fiddes Hurlie Substation: Visualisations Figure 8.5d Viewpoint 2: Nether Wyndings





OS reference: 381838 E 785382 N AOD (Above Ordnance Datum): 101.39 m Direction of view: 300° Horizontal field of view: 53.5° (planar projection)

Vertical field of view:	18.2°
Image Enlargement Factor:	150%
Paper size:	841 x 297 mm (half A1)
Correct printed image size:	820 x 260 mm

Camera:	NIKON D750
Lens:	Nikkor AF 50mm f/1.8E
Camera height:	1.5 m (above AOD)
Date and time:	30/11/2023 09:22

Data Sources: Topography to inform AOD heights: 50cm National DTM (2020), Environment Agency. 3D model informed by Site option layouts and development height parameters provided by Burns and Mc-donnell in Revit (.rvt) format on 23/08/24.

SSEN Fiddes Hurlie Substation: Visualisations Figure 8.5e Viewpoint 2: Nether Wyndings



LUC


OS reference: 381838 E 785382 N AOD (Above Ordnance Datum): 101.39 m Direction of view: 300° Horizontal field of view: 90° (cylindrical projection)

Vertical field of view:	27°
Image Enlargement Factor:	96%
Paper size:	841 x 297 mm (half A1)
Correct printed image size:	820 x 250 mm

Camera:NIKON D750Lens:Nikkor AF 50mm f/1.8DCamera height:1.5 m (above AOD)Date and time:30/11/2023 09:22

Data Sources: Topography to inform AOD heights: 50cm National DTM (2020), Environment Agency. 3D model informed by Site option layouts and development height parameters provided by Burns and Mc-donnell in Revit (.rvt) format on 23/08/24.

Extent of proposed substation



SSEN Fiddes Hurlie Substation: Visualisations Figure 8.5f Viewpoint 2: Nether Wyndings